

## **The London Resort Development Consent Order**

BC080001

**Environmental Statement** 

**Volume 3: Figures** 

Figure 11.10 Photoviewpoint Locations

Document reference: 6.3.11.10

Revision: 00

December 2020

Planning Act 2008

The Infrastructure Planning (Applications: Prescribed Forms and Procedure) Regulations 2009

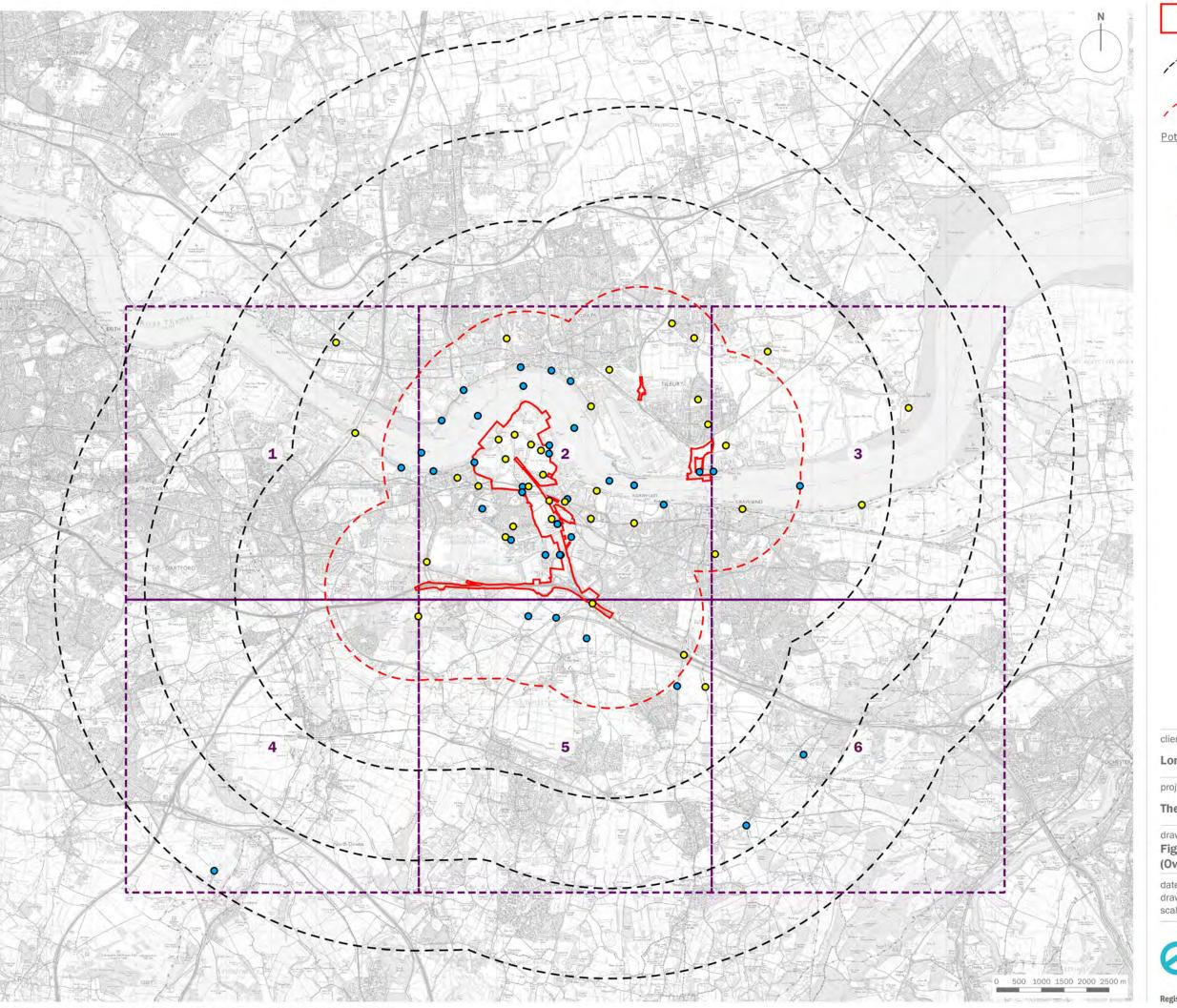
Regulation 5(2)(a)

The Infrastructure Planning (Environmental Impact Assessment) Regulations 2017

Regulation 12(1)

[This page is intentionally left blank]





Order Limits

Range Rings (at 2km intervals)

2km Detailed Study Area

Potential Viewpoint Locations

Wireline Photomontages

Photoviewpoints

lient

**London Resort Company Holdings Limited** 

project title

The London Resort

drawing title

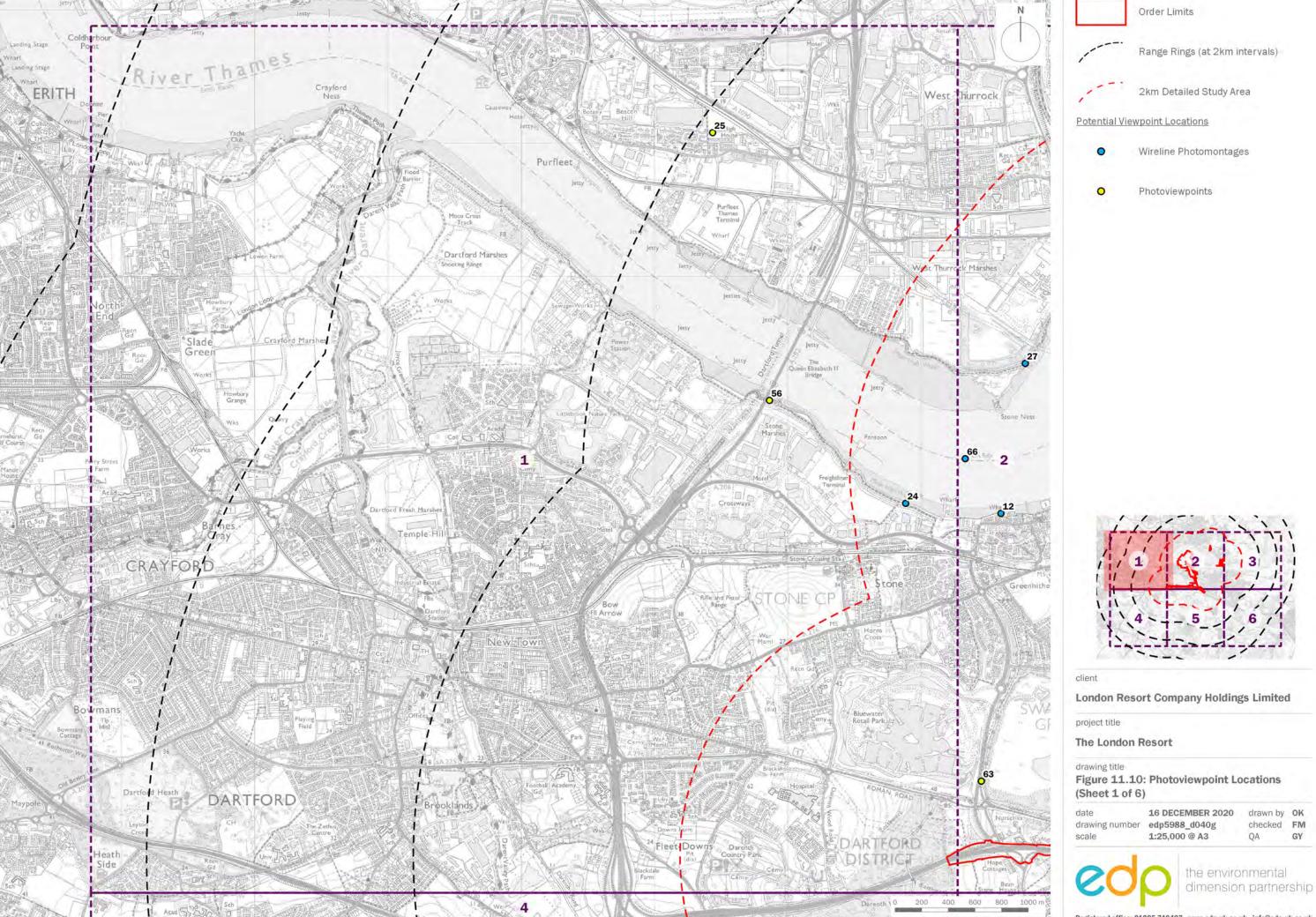
Figure 11.10: Photoviewpoint Locations (Overview)

 date
 16 DECEMBER 2020
 drawn by checked
 0K checked
 FM checked
 FM GY

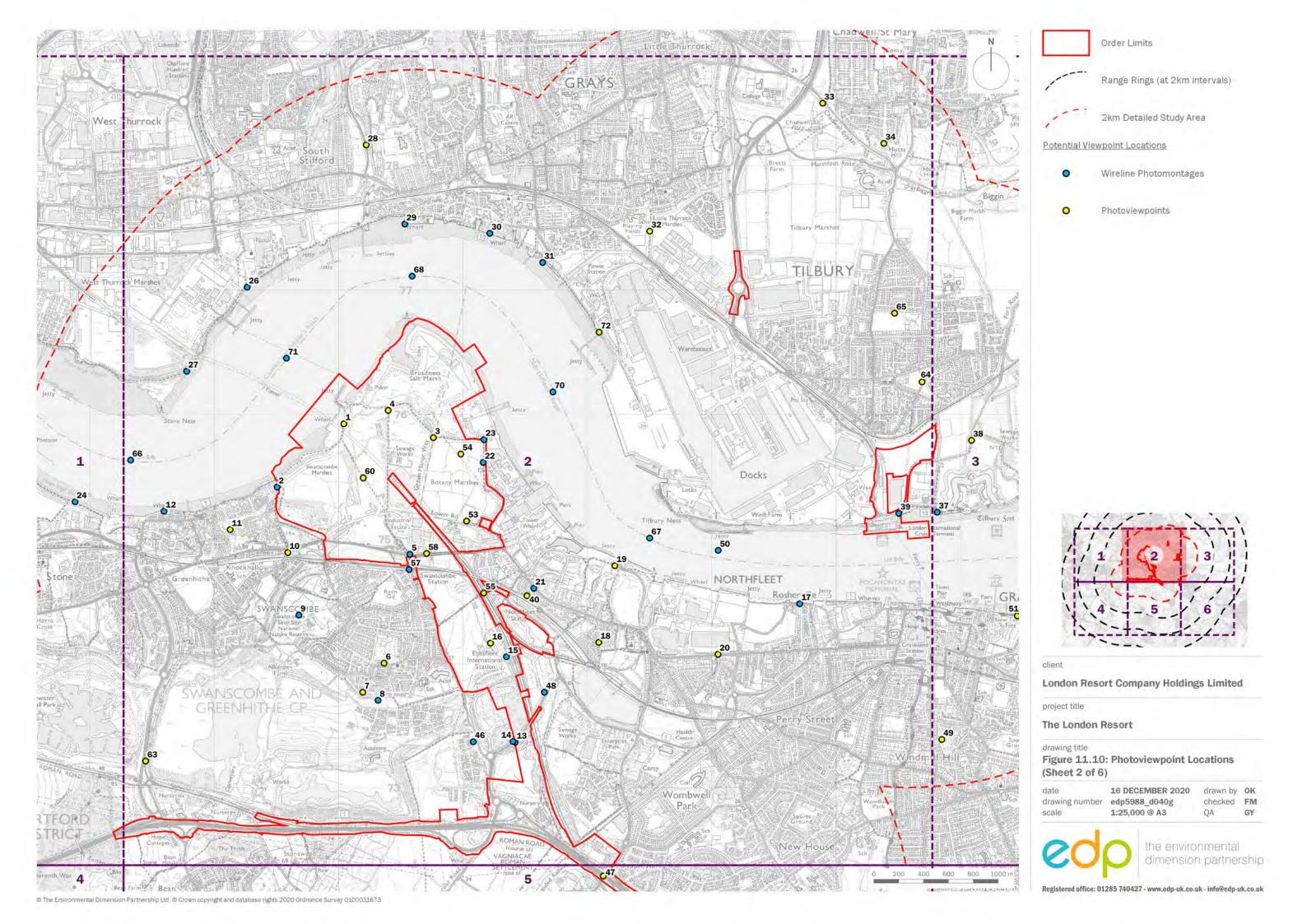
 scale
 1:80,000 @ A3
 QA
 GY

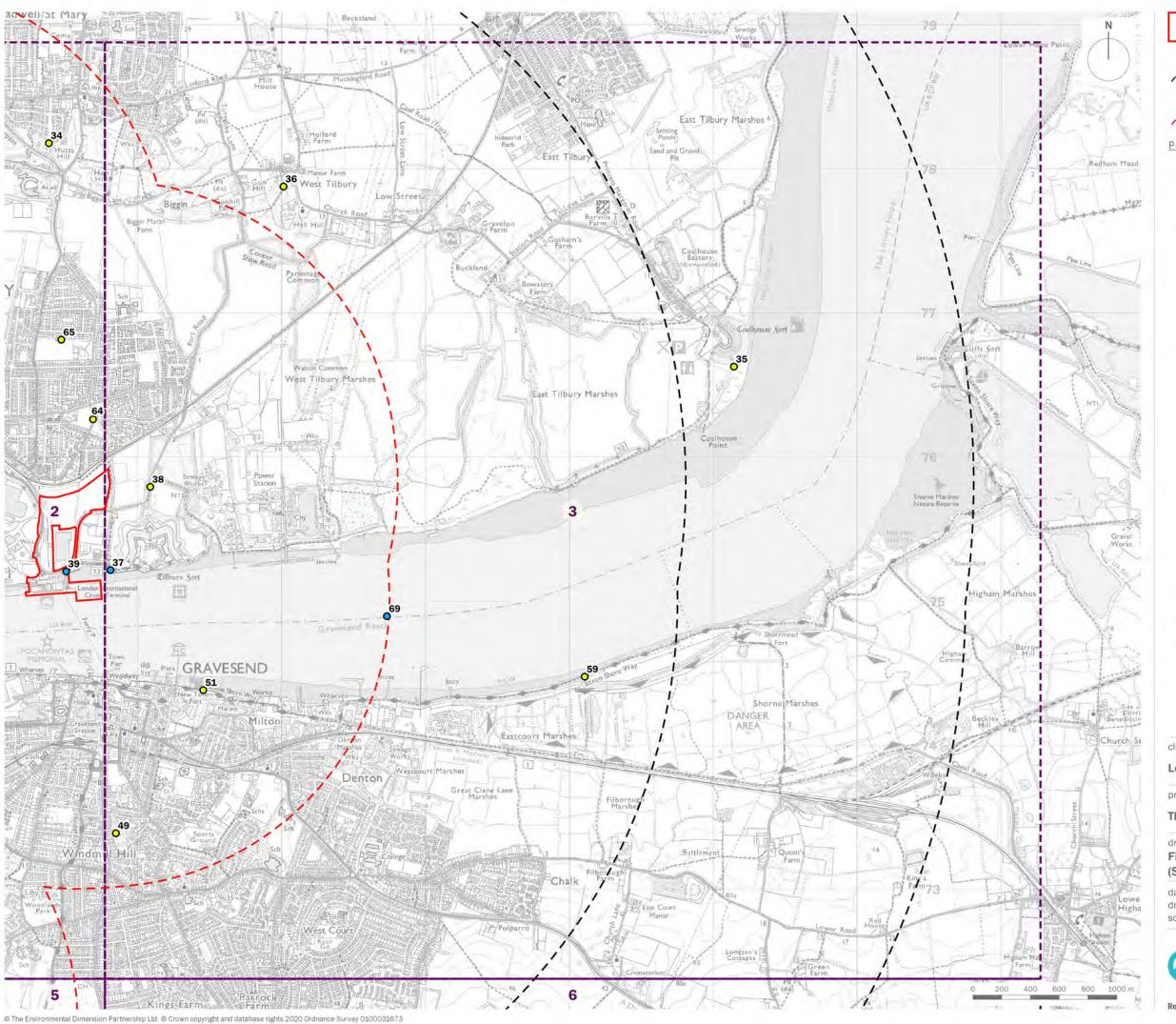


the environmental dimension partnership



© The Environmental Dimension Partnership Ltd. © Crown copyright and database rights 2020 Ordnance Survey 0100031673

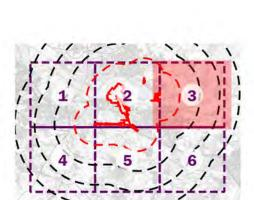






Wireline Photomontages

Photoviewpoints



client

**London Resort Company Holdings Limited** 

project title

The London Resort

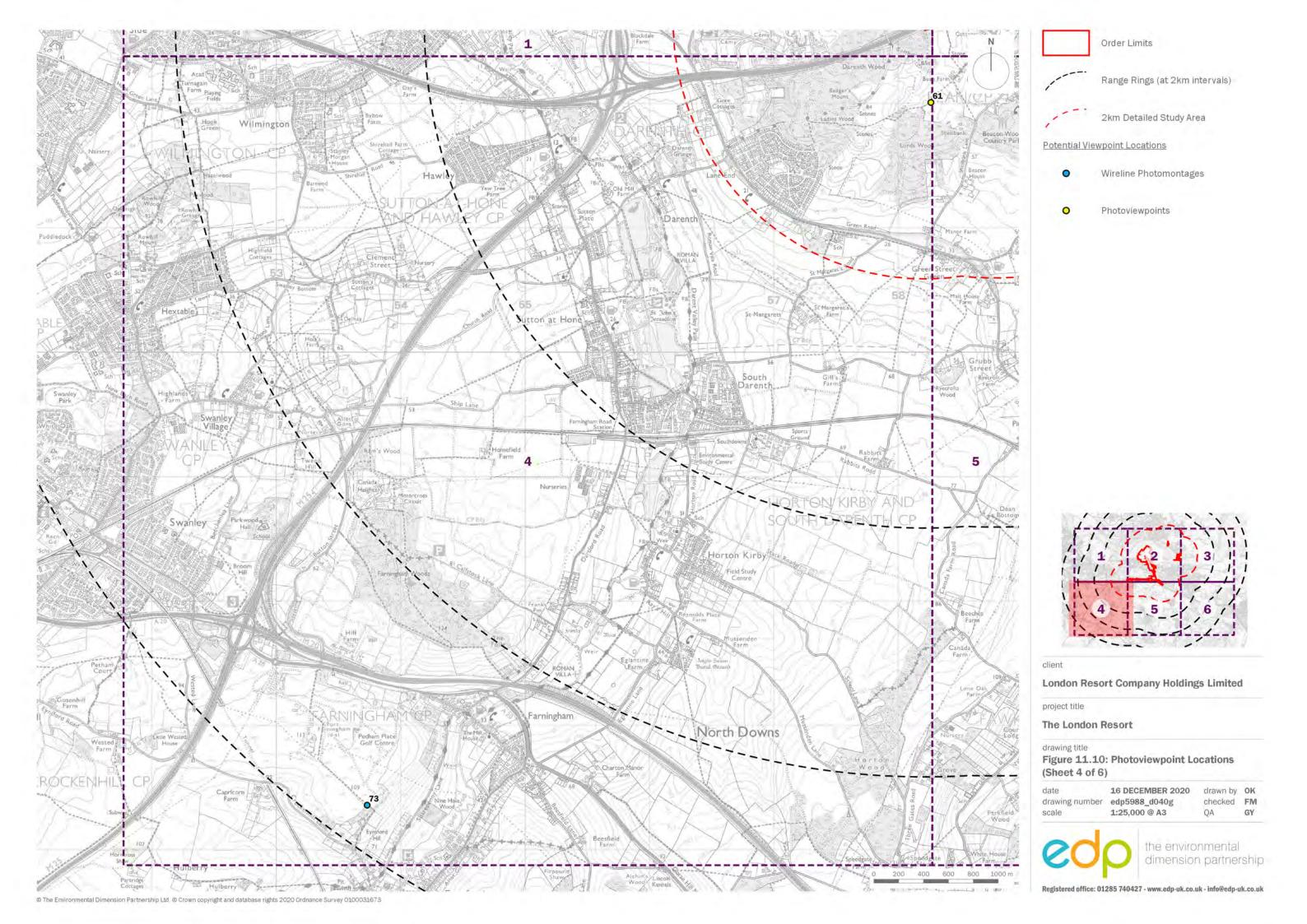
drawing title

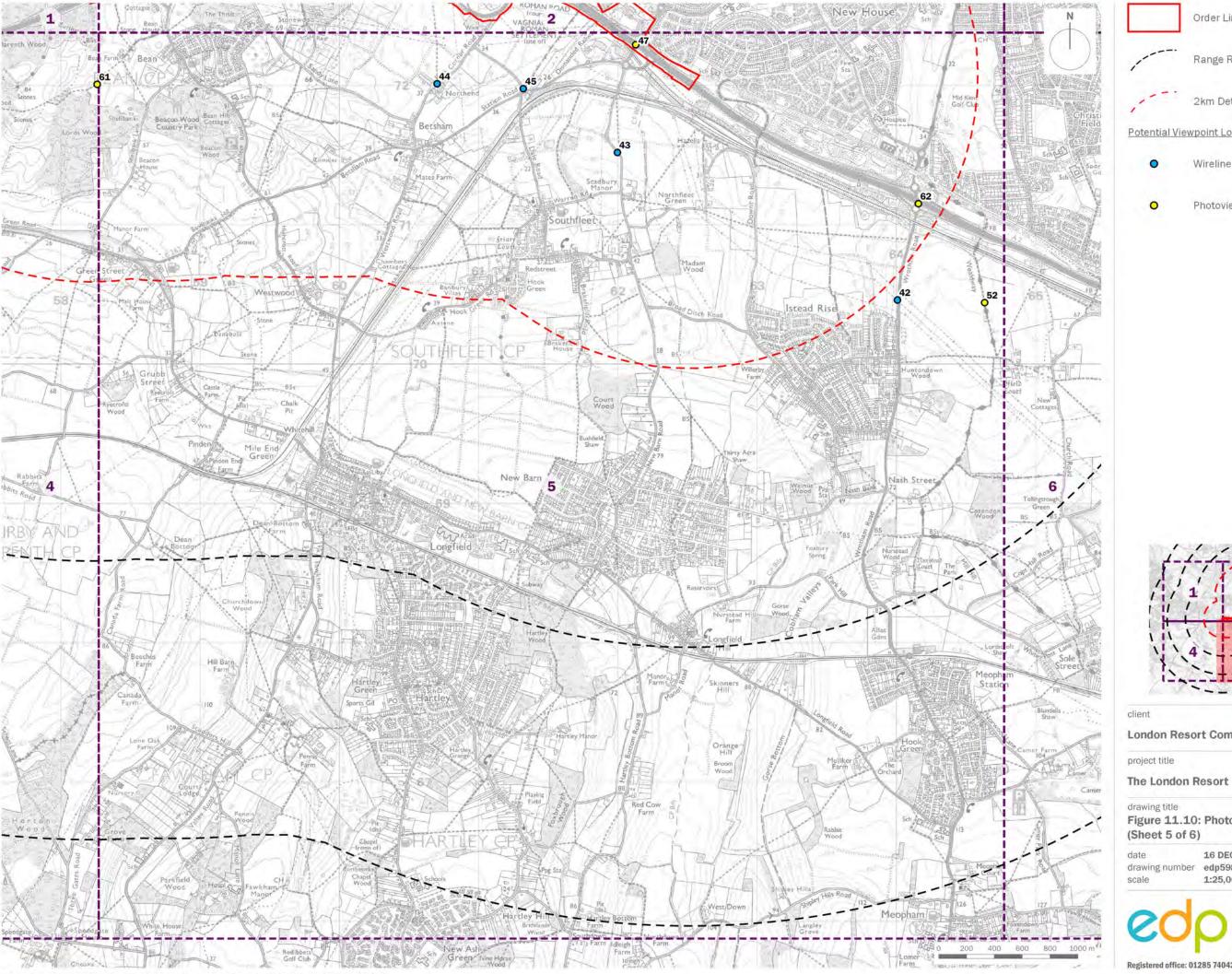
Figure 11.10: Photoviewpoint Locations (Sheet 3 of 6)

date 16 DECEMBER 2020 drawn by OK drawing number edp5988\_d040g checked scale 1:25,000 @ A3 QA GY



the environmental dimension partnership

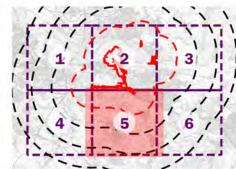






Wireline Photomontages

Photoviewpoints



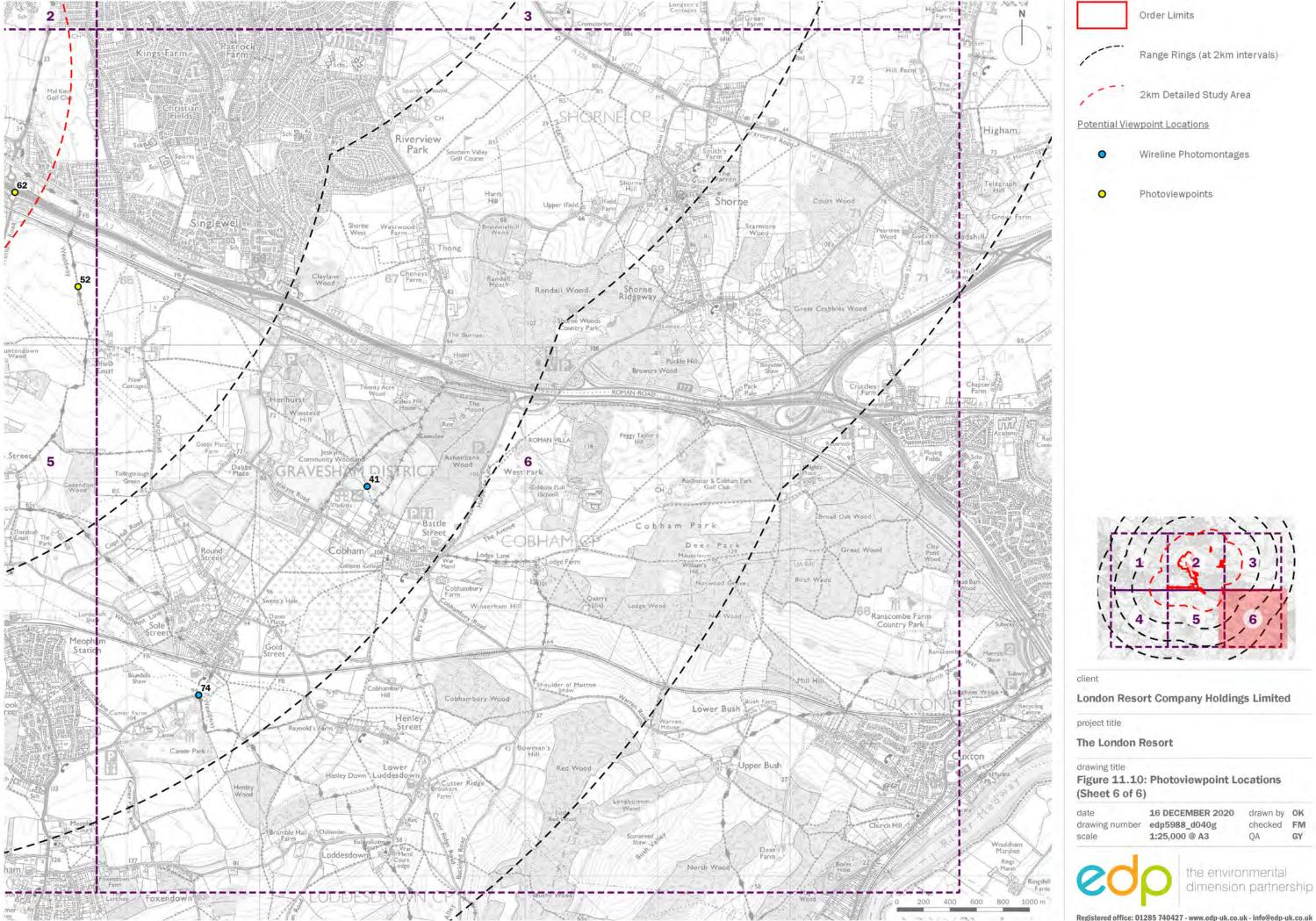
**London Resort Company Holdings Limited** 

Figure 11.10: Photoviewpoint Locations

16 DECEMBER 2020 drawn by OK drawing number edp5988\_d040g scale 1:25,000 @ A3 checked FM QA



the environmental dimension partnership



© The Environmental Dimension Partnership Ltd. © Crown copyright and database rights 2020 Ordnance Survey 0100031673

checked FM

QA